## Current route of Footpath 79 to be extinguished

## Point A looking towards Q

BO




## Current route of Footpath 79 to be extinguished



## Current route of Footpath 79 to be extinguished

# Between points A & Q looking towards A





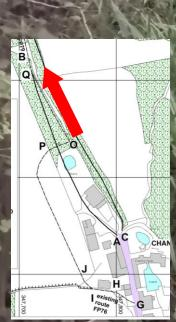
# Point C looking



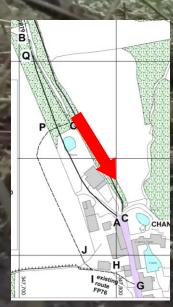
## View from current route of Bridleway 80



# Between points C & D looking north



# Between points C & D looking south



## Point D looking north



## Point D looking south





## Between points D & E looking south south east

B



# Point F looking towards point E





## View from new route of Bridleway 80


## Point G looking north north west







## Point I looking towards J






## Point J looking north west






# Between points J & P looking towards J







# Point O looking towards Q






ERMISSIVE FOOTPATH

# Point Q looking towards O



#### Point B



## Between points B & M looking towards M

B

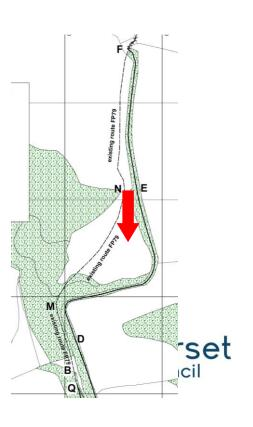
## Between points M & N looking towards N

BQ

# Point N looking towards M

B Q

## Point N looking towards M





## Between points N & F looking towards F

B

